


SCALE 1:100000

LAKE

CONTOUR INTERVAL 20 METRES Magnetic North is 9.1 degrees East of Grid North.

© Department of Finance, Services and Innovation 2017.



Survey landmark (with height) Holly ▲ 169 Ancillary contour. Spot height Contours. Depression contour Cliff, with relative height. Rocky pinnacle Quarry or gravel pit. Levee or dyke Closed forest: 80-100% crown cover. Open forest: 50-80% crown cover Woodland: 20-50% crown cover. Pine forest Orchard, plantation or vineyard. Mangrove

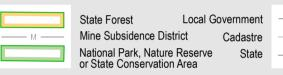
Power transmission line (19.1kV and above) Cableway Pipeline, water. Pipeline, other O Perennial lake. Intermittent lake. Mainly dry lake Wet swamp. Dry swamp

Land subject to inundation. Sand Intermittent stream, with waterfall Mainly dry stream. Perennial stream Large dam or weir Ferry route Lighthouse or beacon. Breakwater

Jetty or wharf. Rock, bare or awash Slipway. Anchorage. Wreck Rock shelf. Reef Rocky shoreline. Intertidal flat ■ •Lauren Building, small. Building, large. Homestead

•w •s •SES Place of worship. School. State Emergency Service A P E Ambulance station. Police station. Emergency headquarters •FS •T •PO Fire station. Telephone exchange. Post office oz [Z] •H Electricity substation, small. Electricity substation, large. Hospital ★ *RFS Wind generator. Windpump. Rural fire station DP 779432 34 Cadastral deposited plan, lot number

BOUNDARIES




Disclaimer: The publisher of and/or contributors to this publication accept no responsibility for any injury, loss or damage arising from its use or errors or omissions therein. While all care is taken to ensure a high degree of accuracy, users are invited to notify any discrepancies and should use this map with due care. The 2017 edition of the Topographic GeoPDF may differ from the current printed version.

Data extraction date 9/9/2017. Road and track information displayed in State Forest Areas on this map was supplied by

LAKE VICTORIA

7130 1: 100 000



TRESPASS: Depiction of a road or track does not necessarily indicate a public right of way. Unlawful entry upon private land or a restricted area and/or wilful damage of



